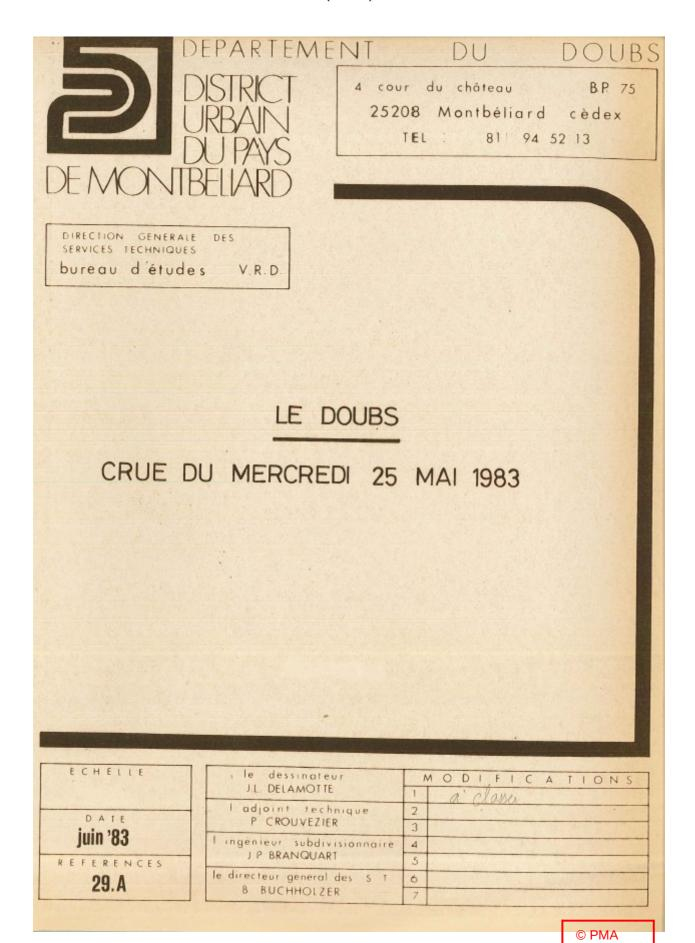
## <u>Photographies de l'inondation du 25 mai 1983 à Montbéliard, Audincourt et Voujeaucourt</u> (Pays de Montbéliard Agglomération)

(DUPM)
























































POINTS DE MESURE	Côtes calculées		Cote mesurée
	Q 10	Q 100	le 25/5/83
Pont C.D. 34 A	316,90	317,70	317,00
Pont autoroute A 36	316,30	316,90	316,45
Barrage de Belchamp			
Amont	315,60	316,20	316,00
Aval	315,40	316,00	315,75
Barrage Cellier	313,40	313,85	312,80
Passerelle VOUJEAUCOURT	312,50	312,90	312,30
Pont C.D. 438	311,40	311,80	311,90